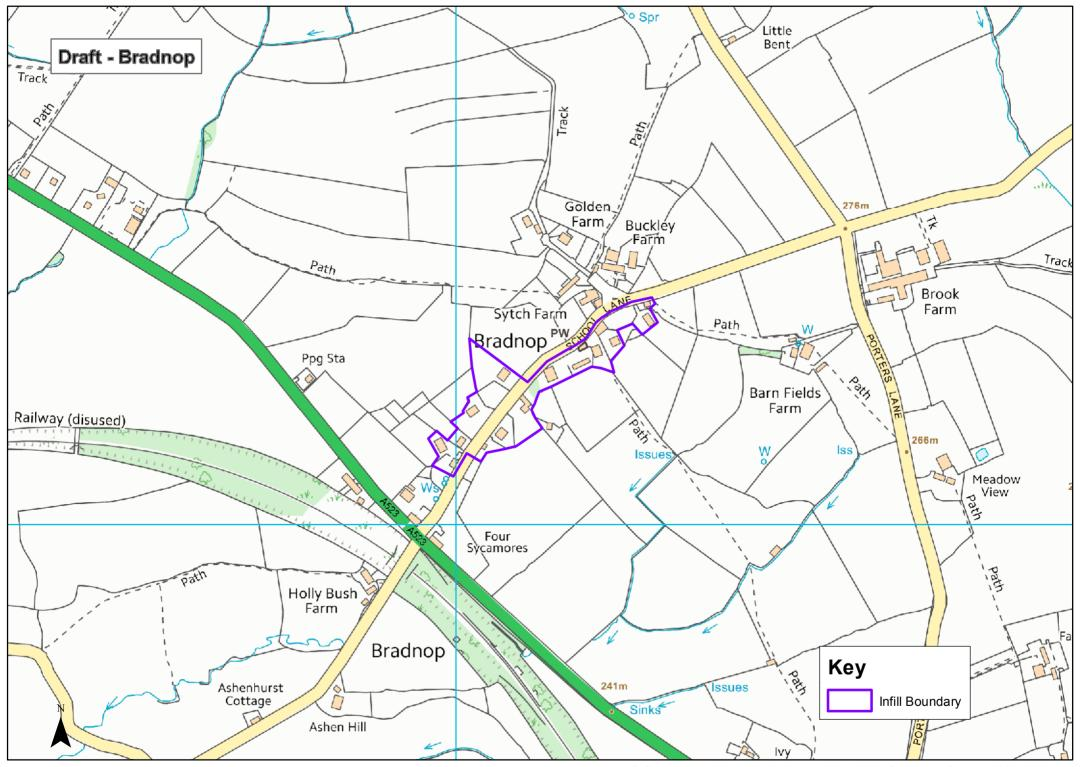
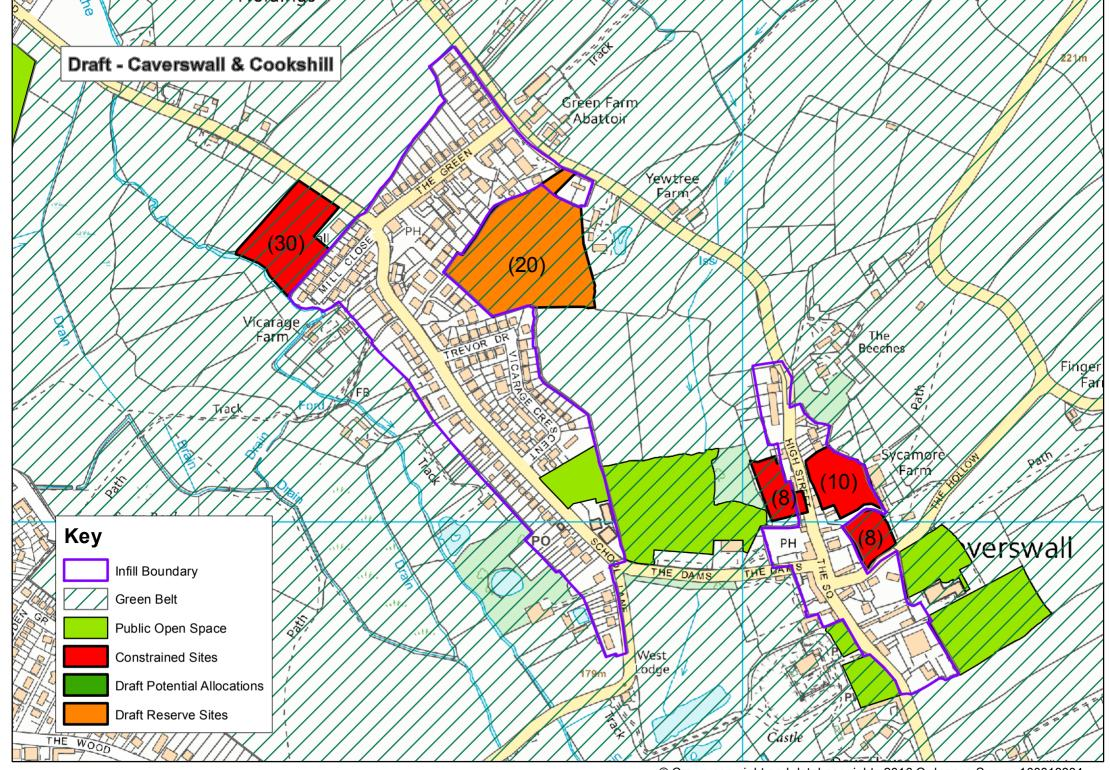


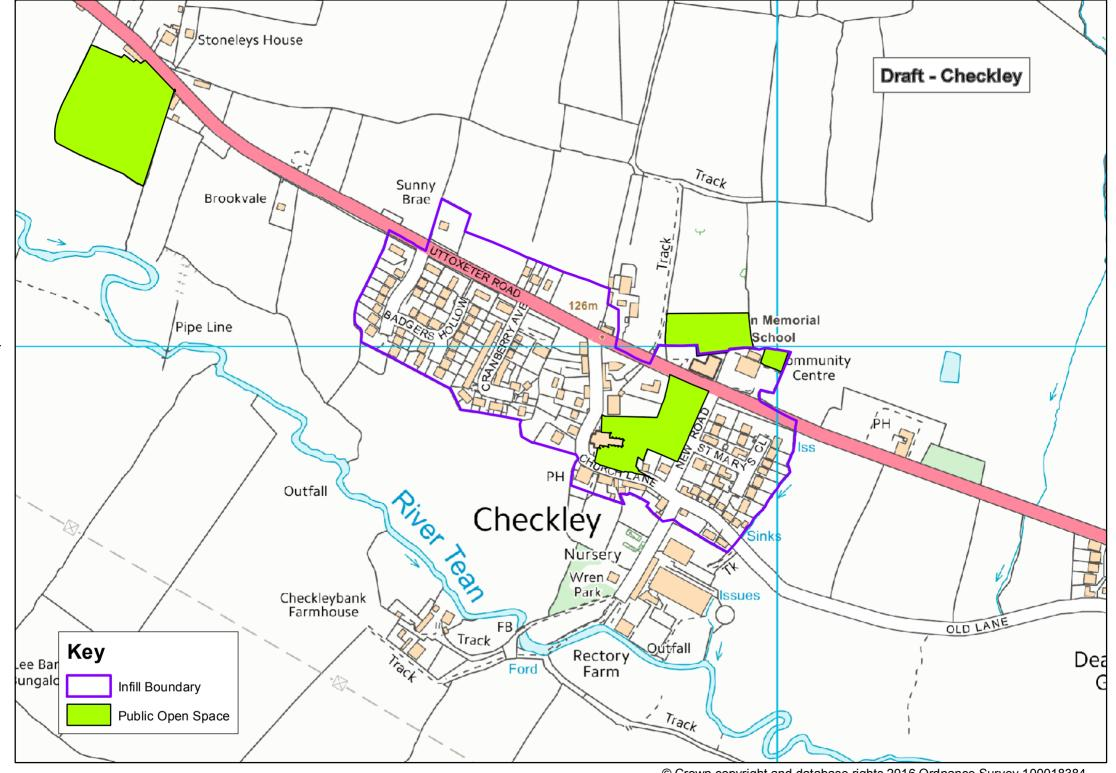
© Crown copyright and database rights 2016 Ordnance Survey 100018384.



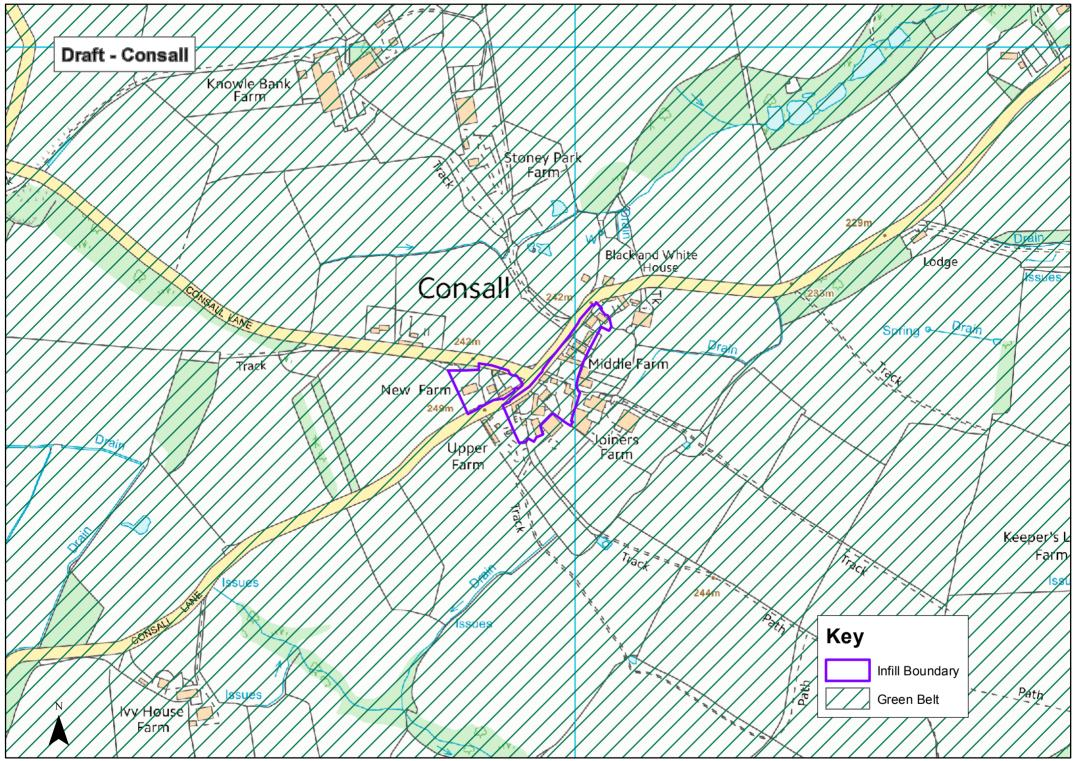
© Crown copyright and database rights 2016 Ordnance Survey 100018384.



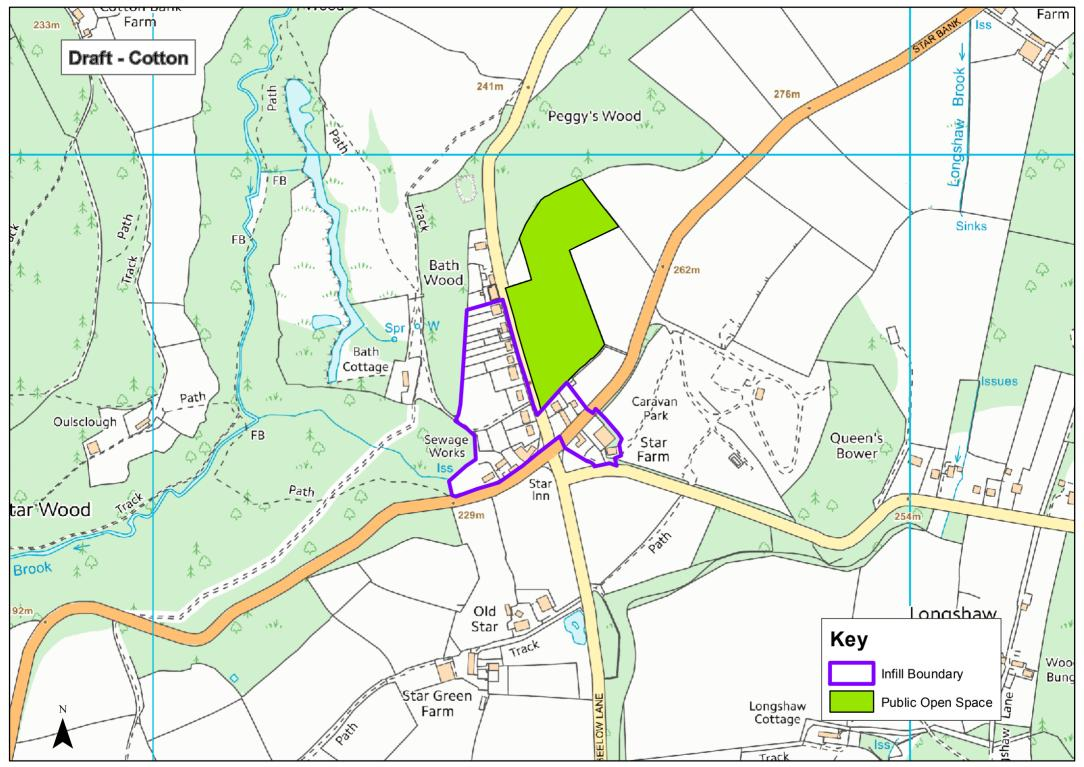
© Crown copyright and database rights 2016 Ordnance Survey 100018384.



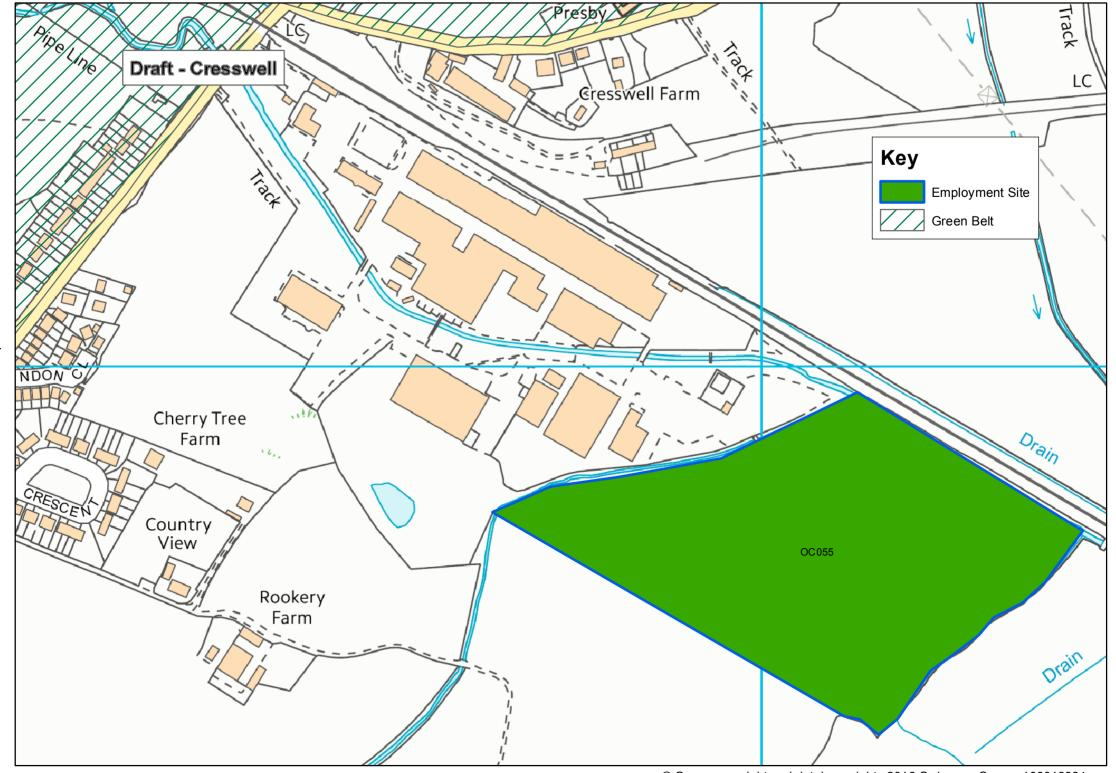
© Crown copyright and database rights 2016 Ordnance Survey 100018384.



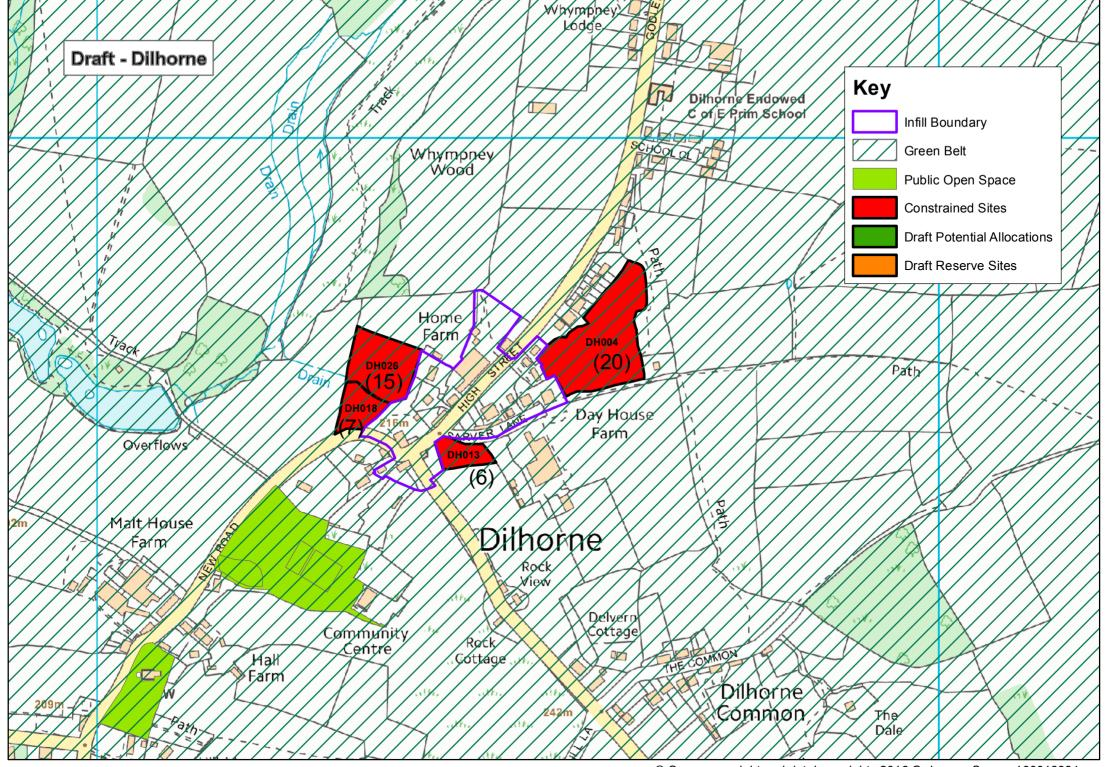
© Crown copyright and database rights 2016 Ordnance Survey 100018384.

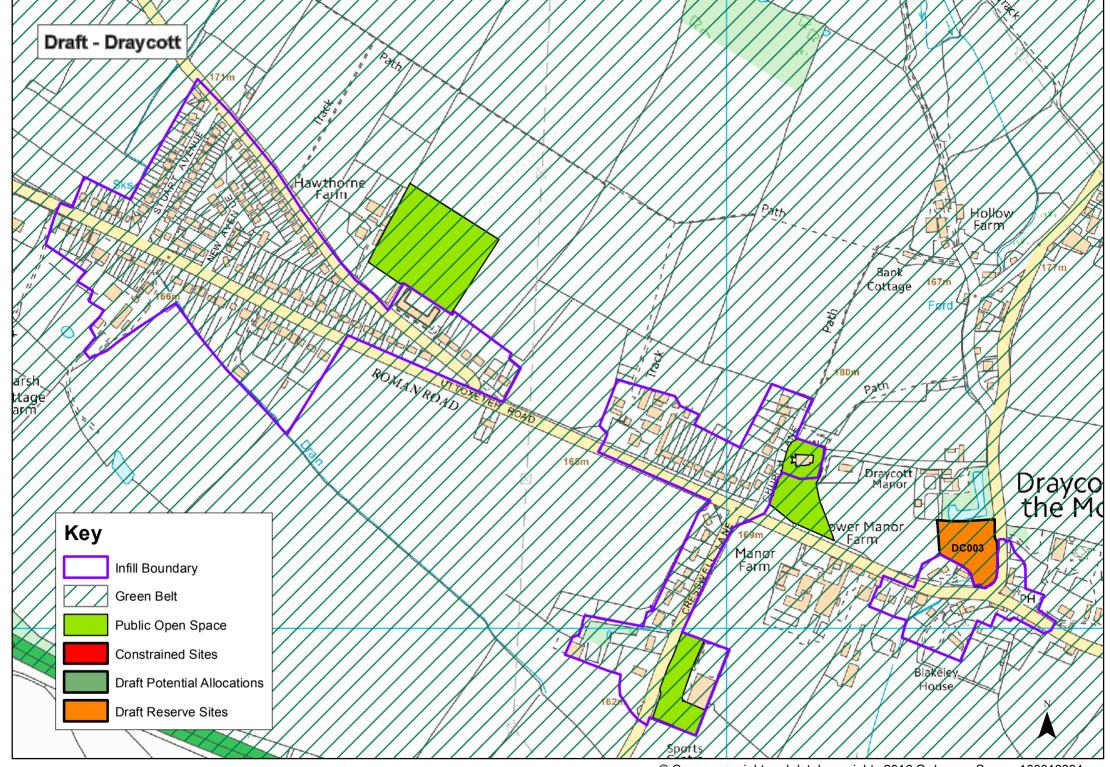


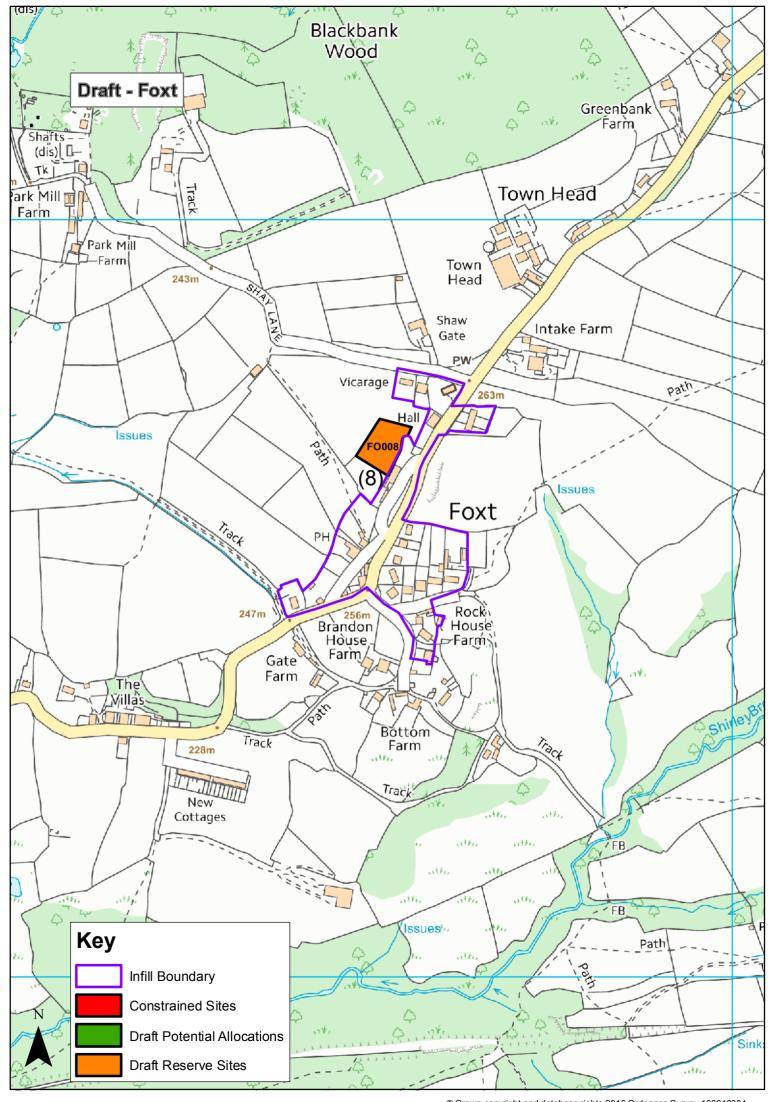
© Crown copyright and database rights 2016 Ordnance Survey 100018384.

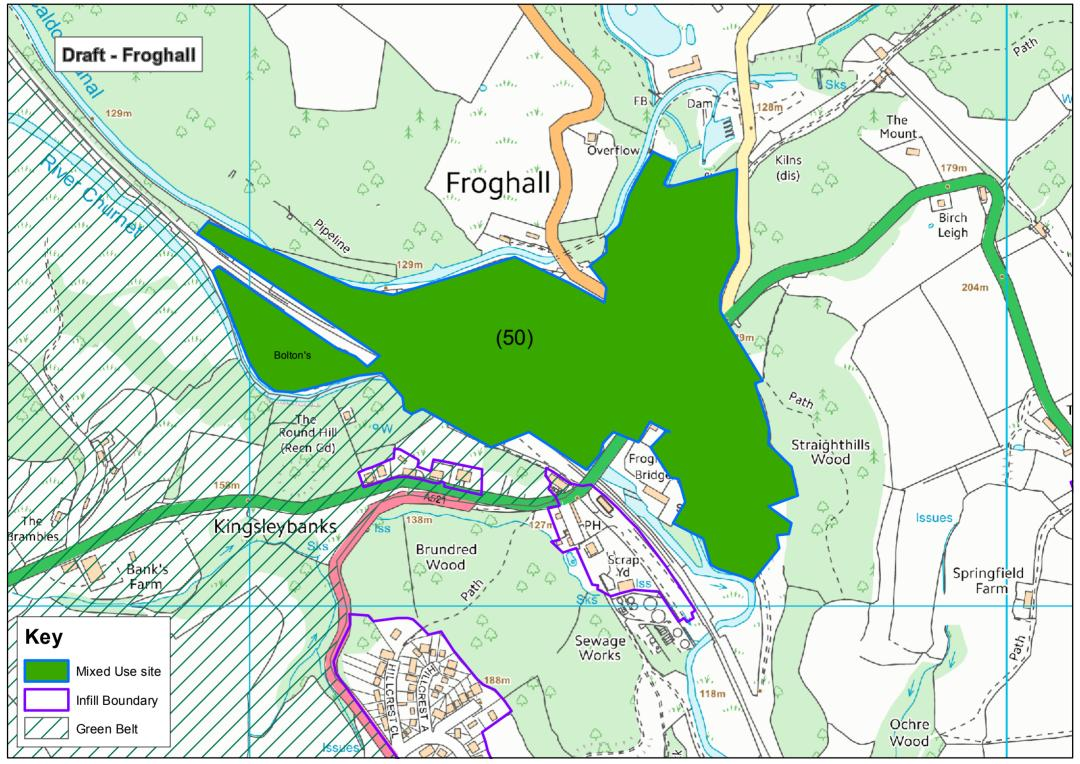


© Crown copyright and database rights 2016 Ordnance Survey 100018384.

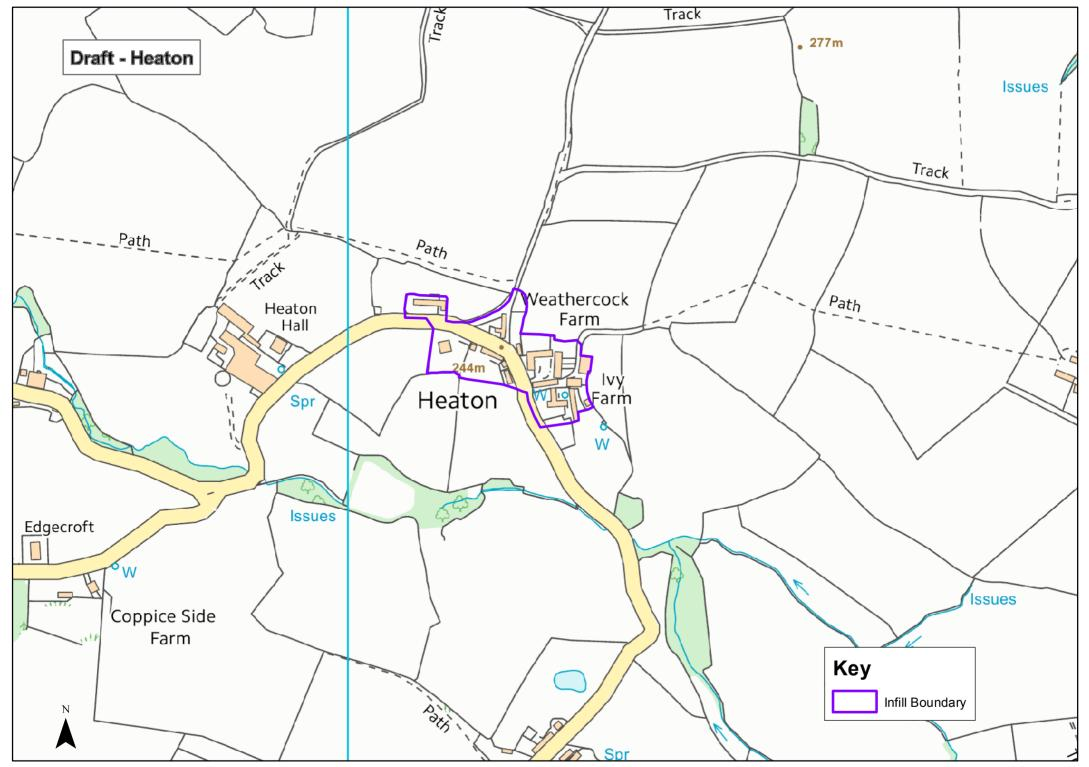




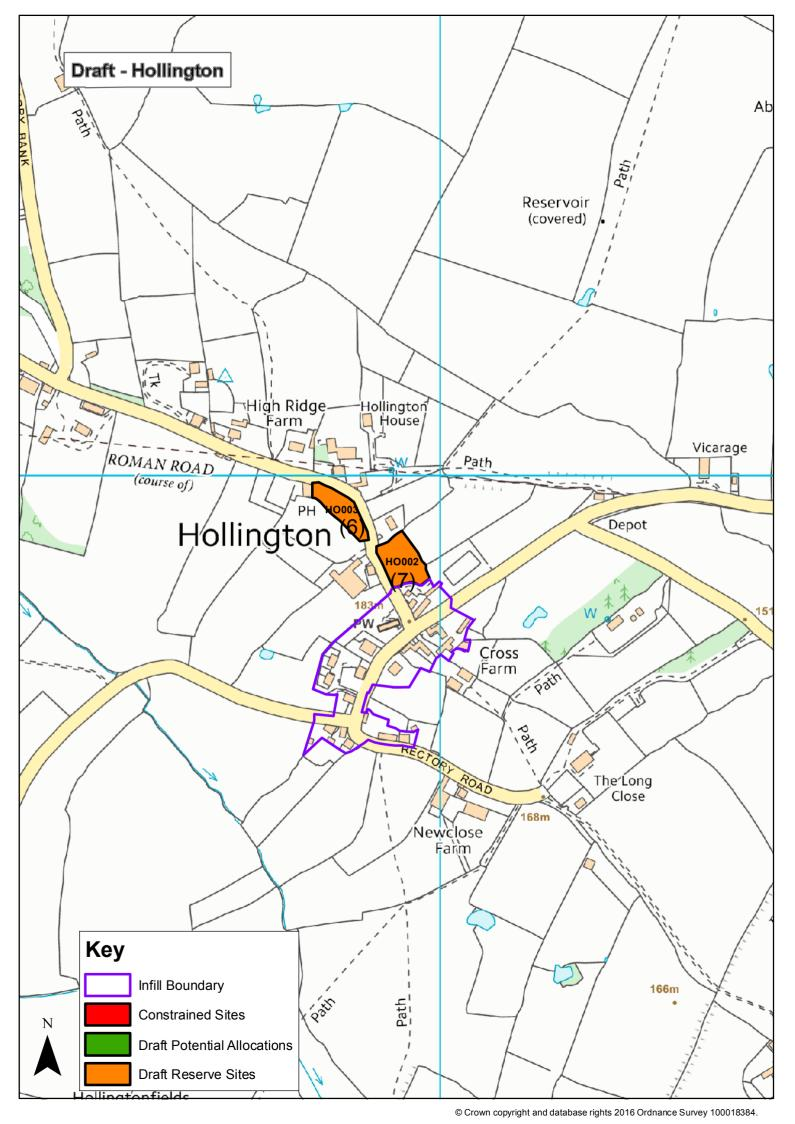


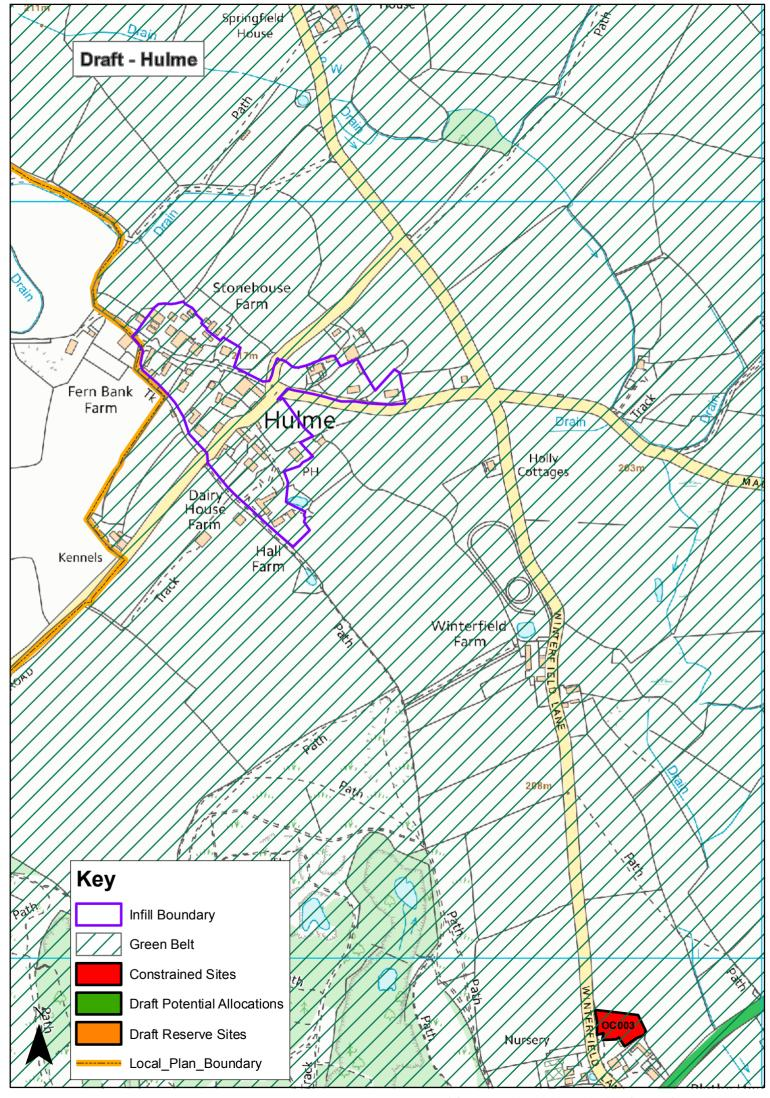


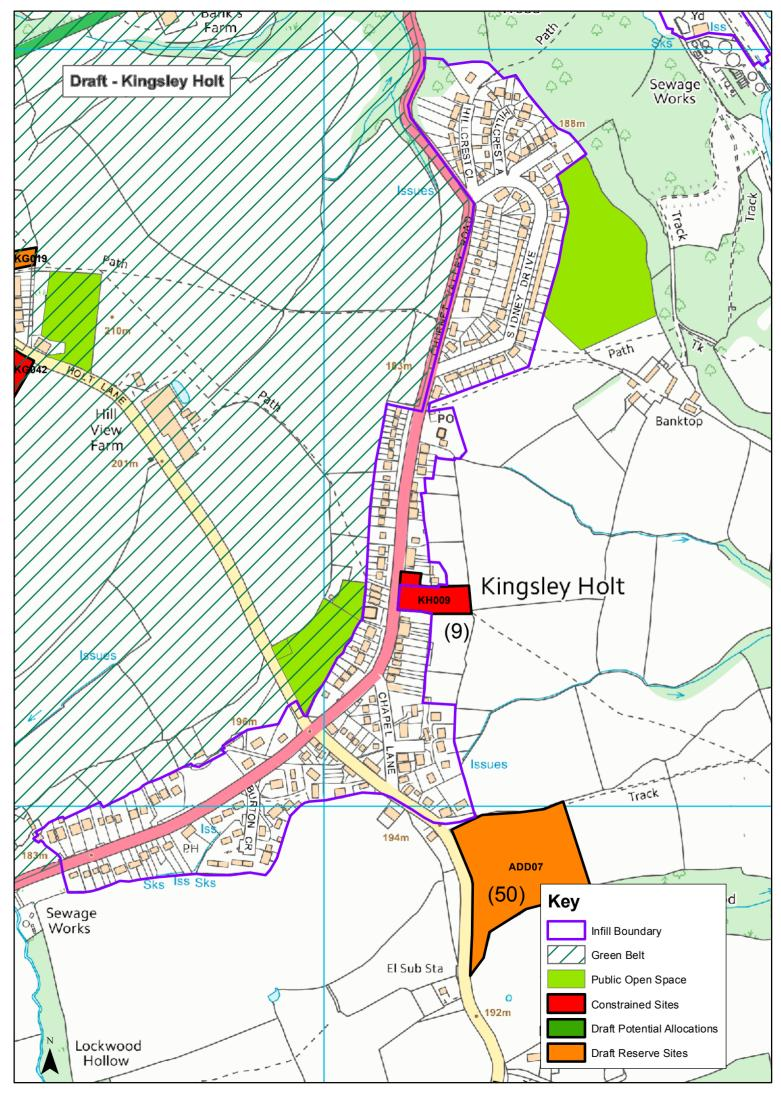
© Crown copyright and database rights 2016 Ordnance Survey 100018384.



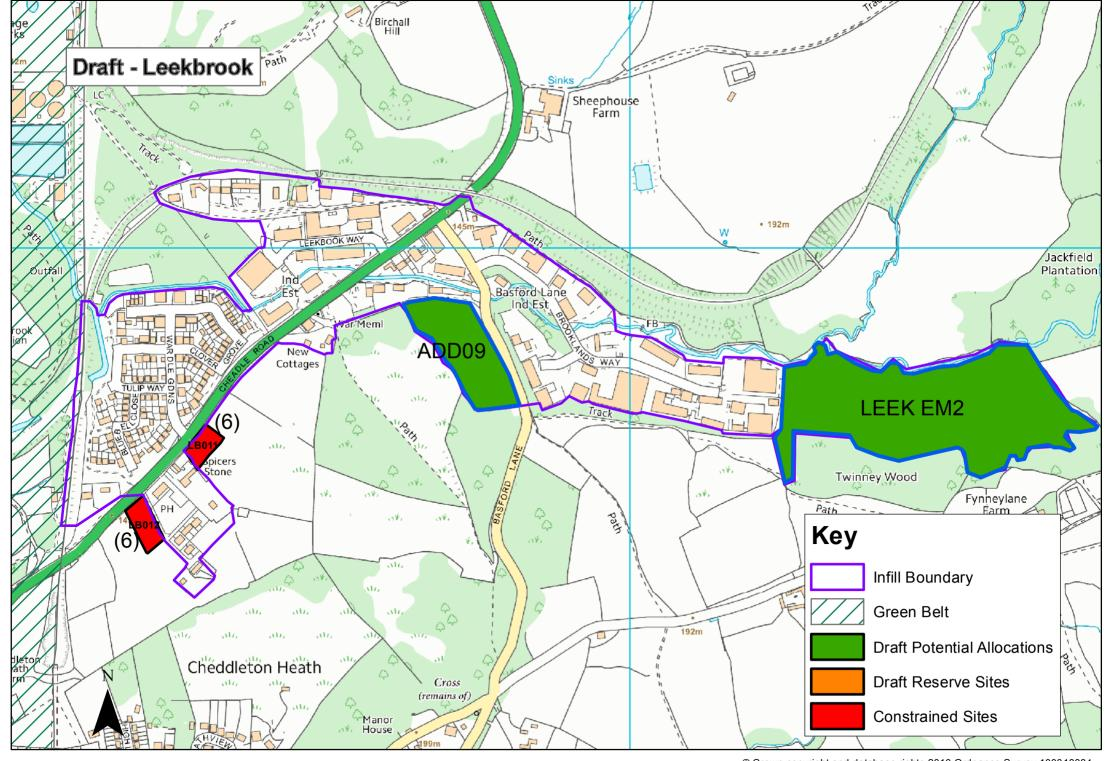
© Crown copyright and database rights 2016 Ordnance Survey 100018384.

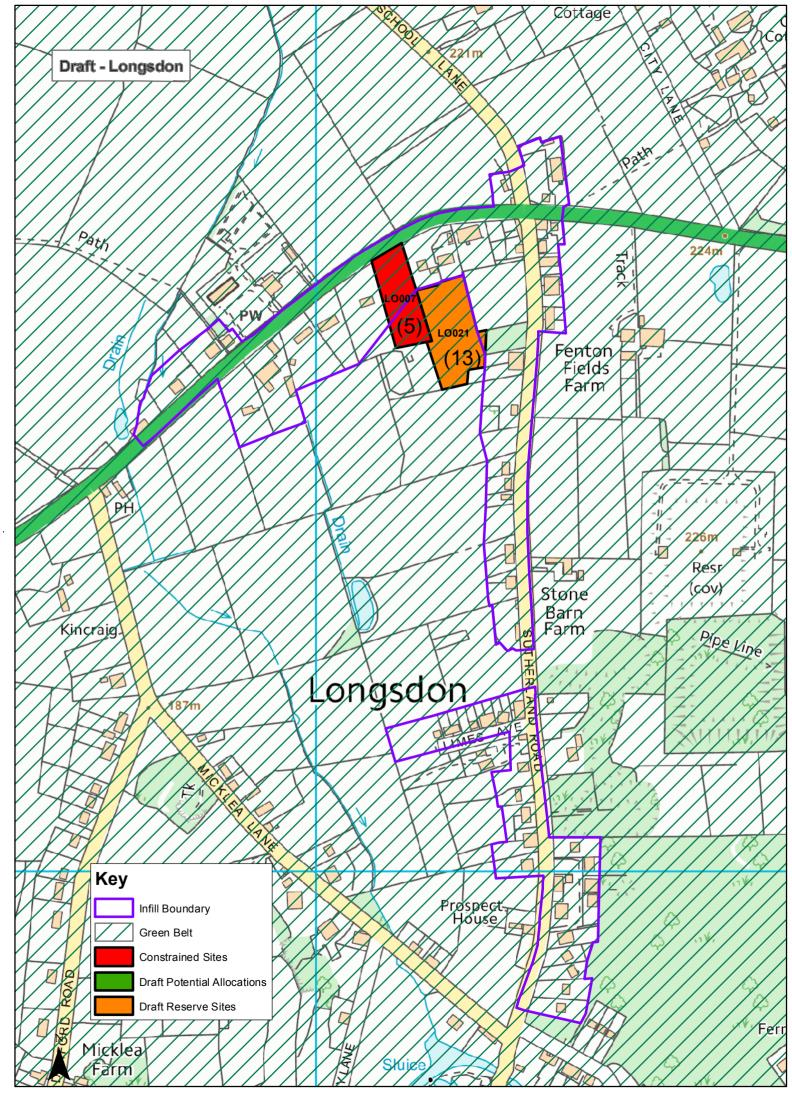


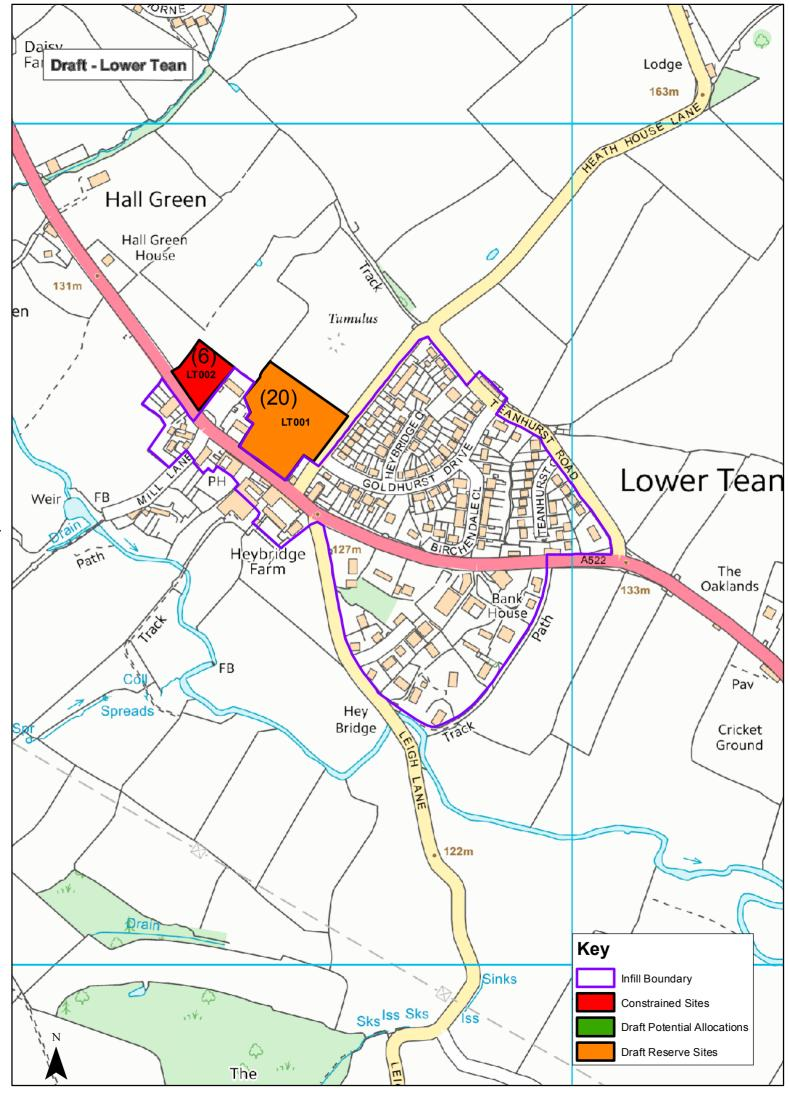




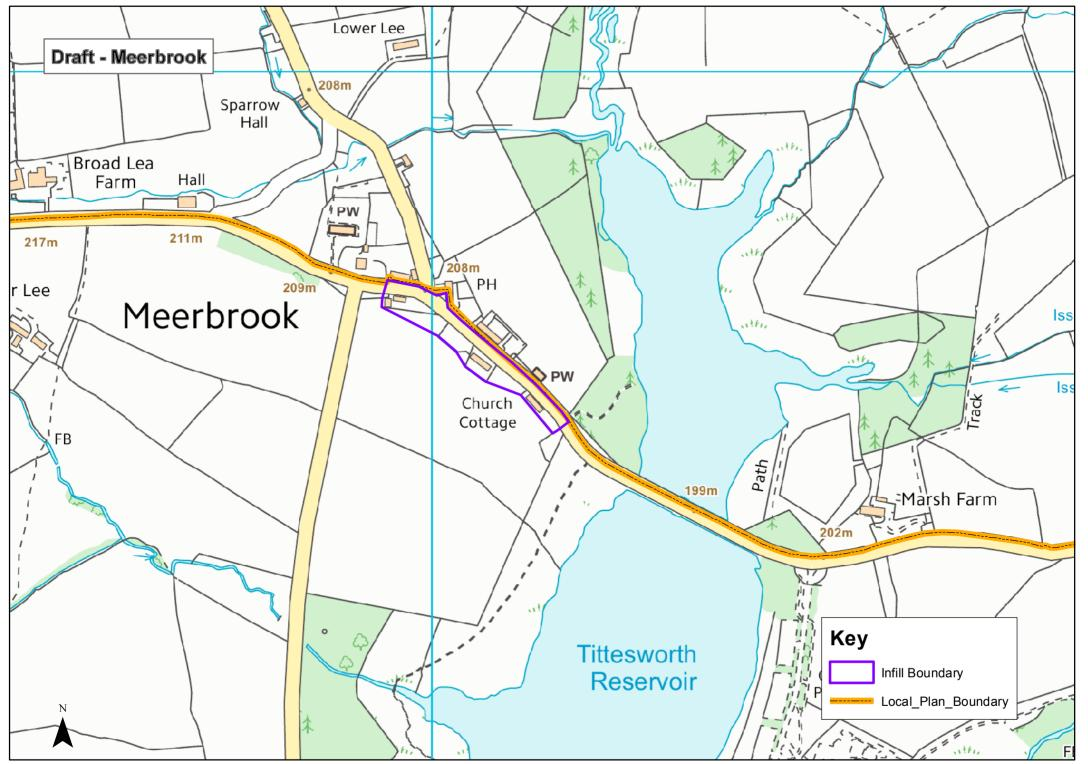
© Crown copyright and database rights 2016 Ordnance Survey 100018384.



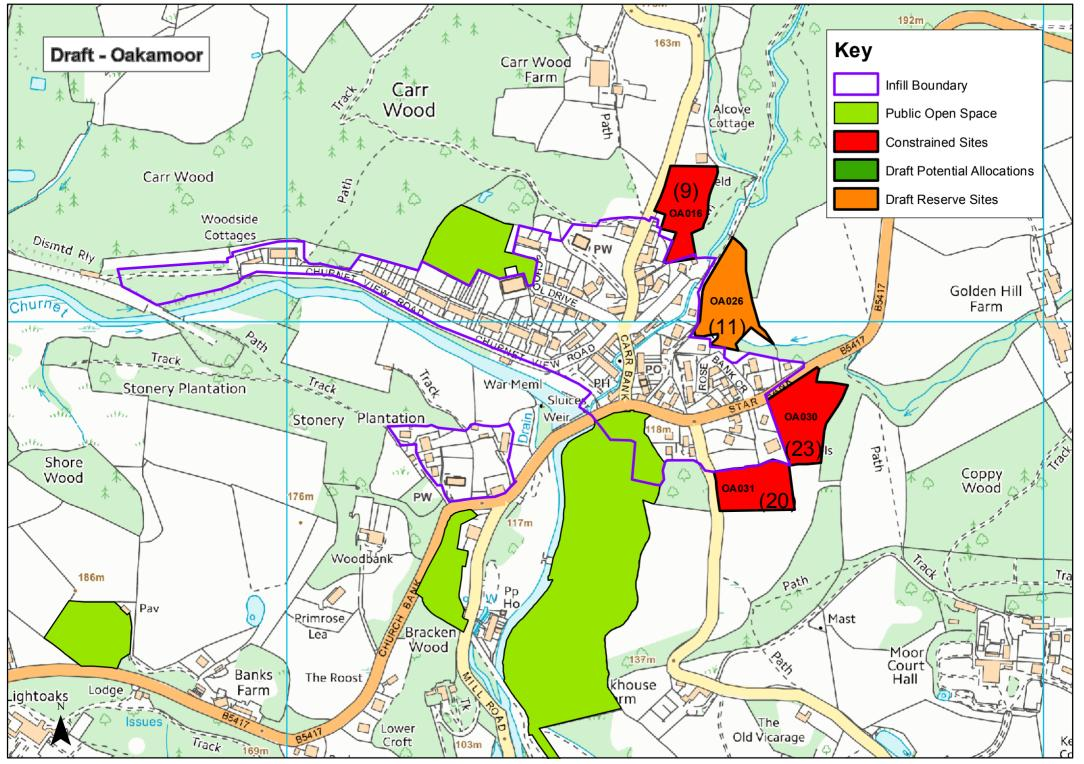




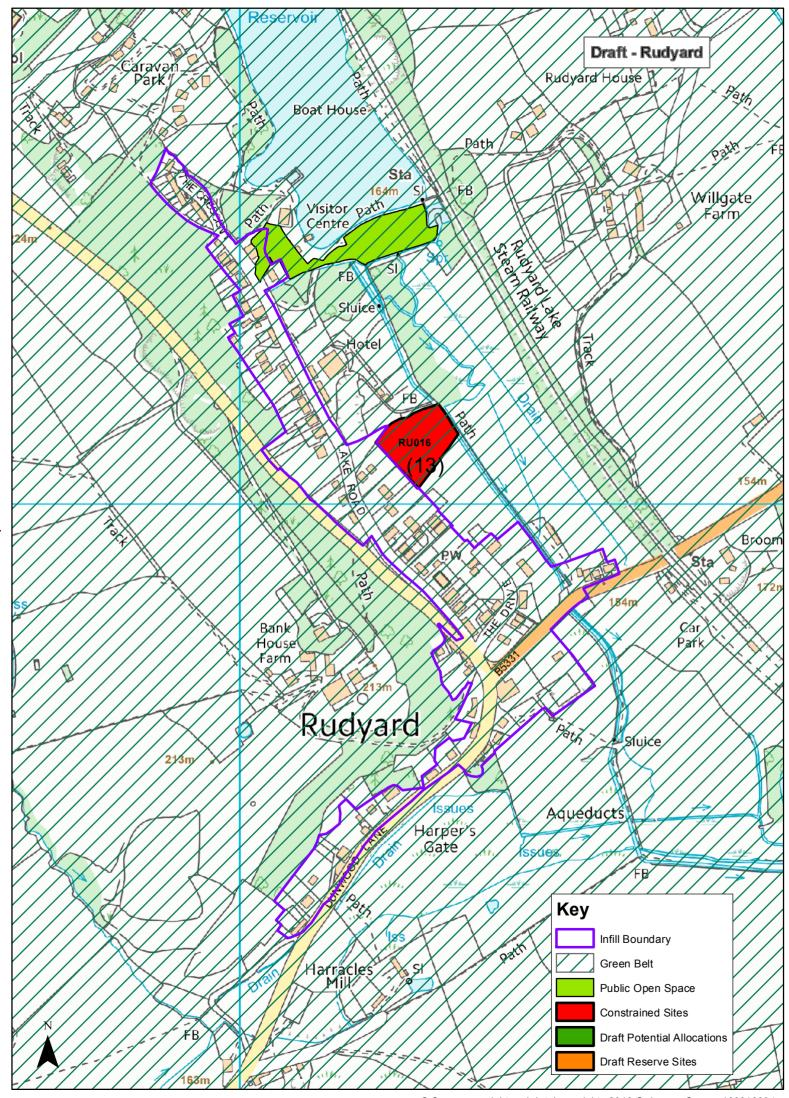
 $\hbox{@}$ Crown copyright and database rights 2016 Ordnance Survey 100018384.



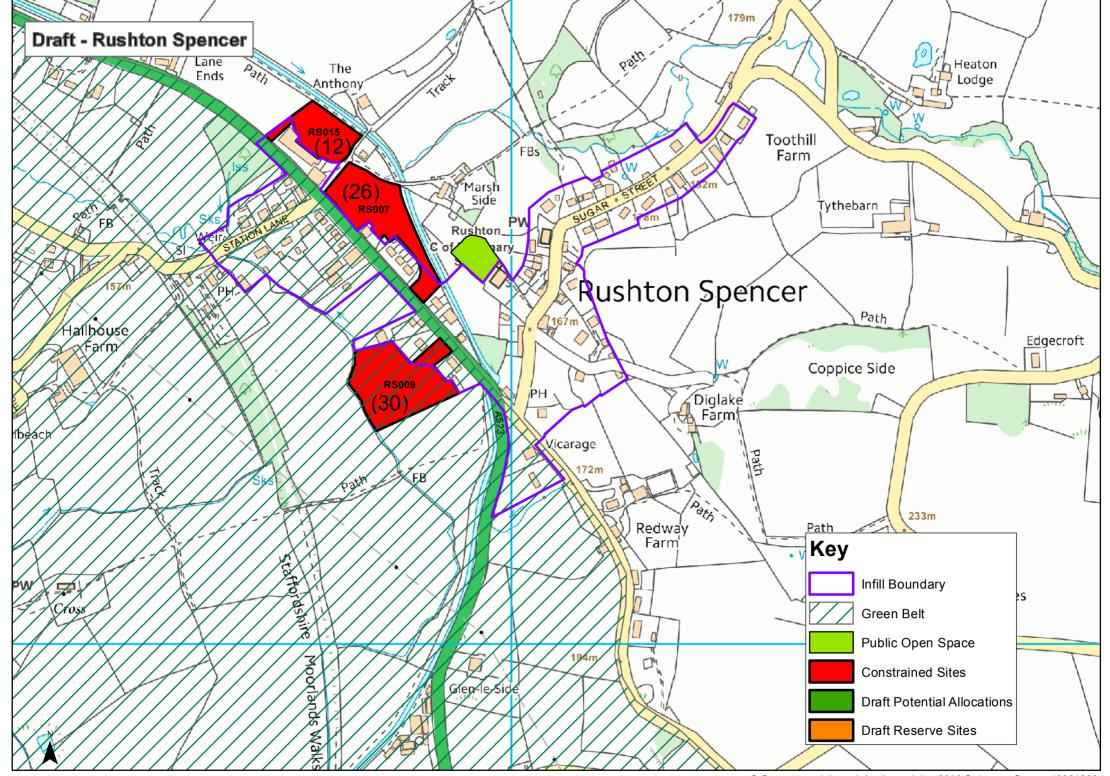
© Crown copyright and database rights 2016 Ordnance Survey 100018384.

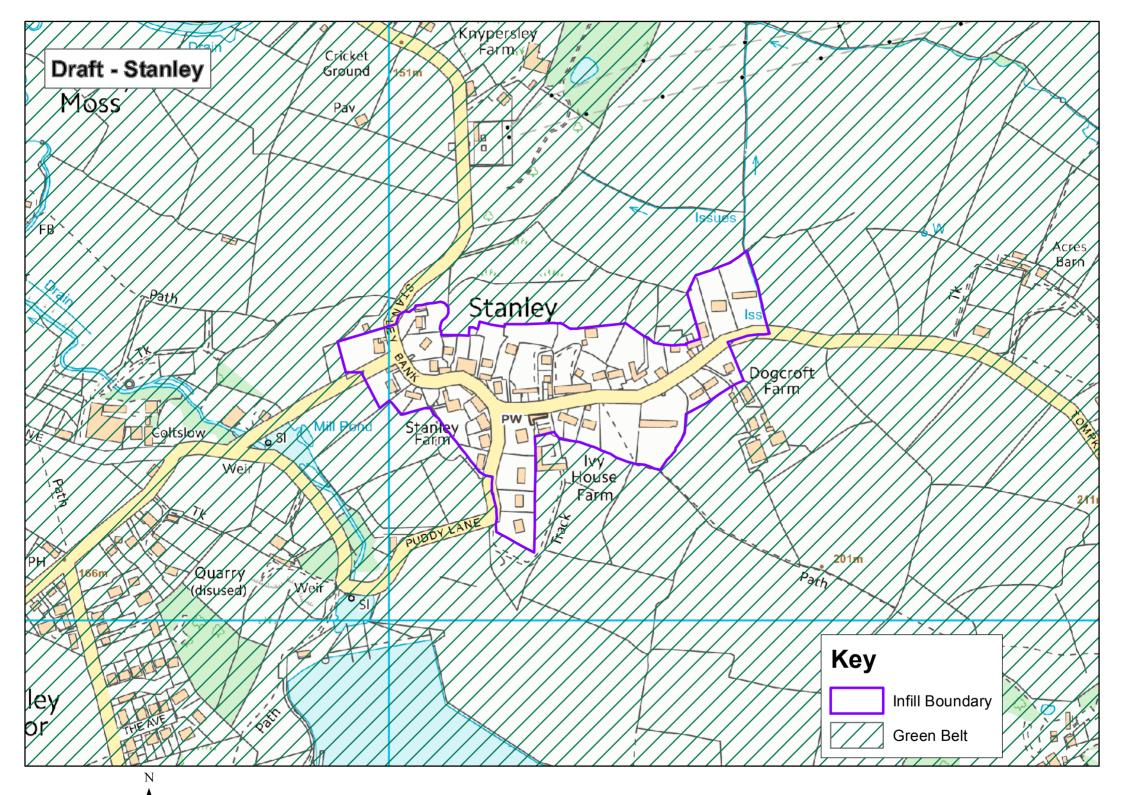


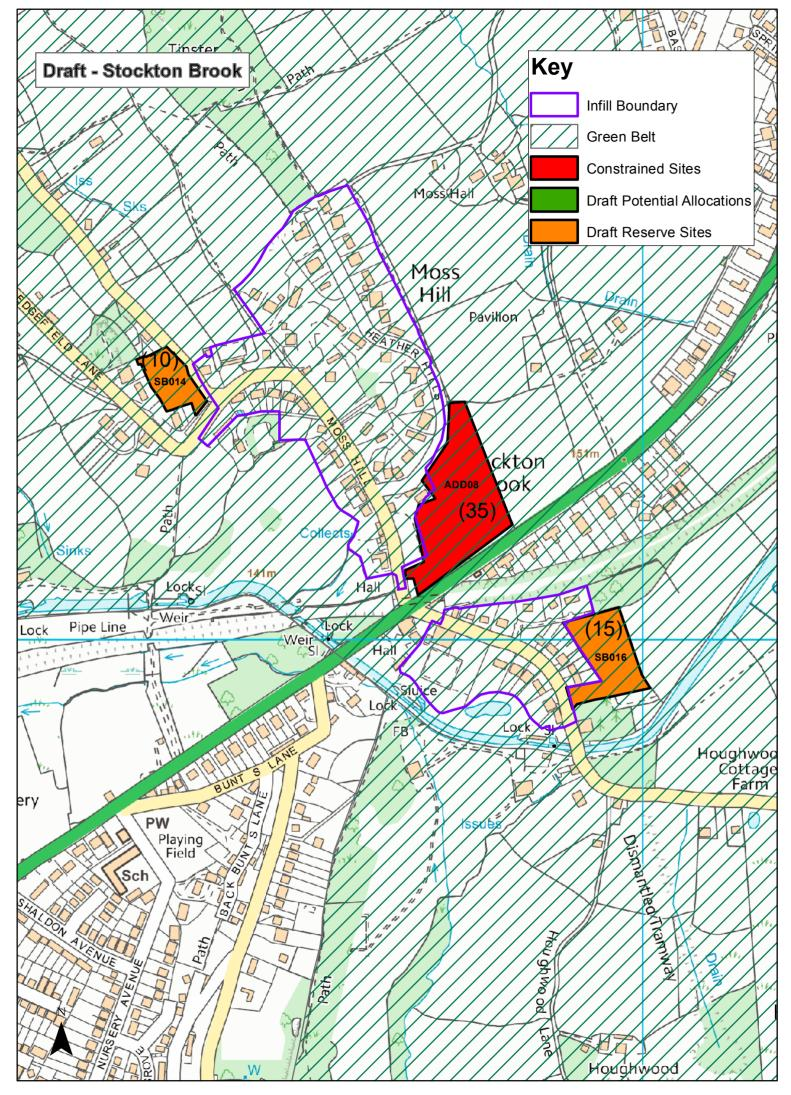
© Crown copyright and database rights 2016 Ordnance Survey 100018384.

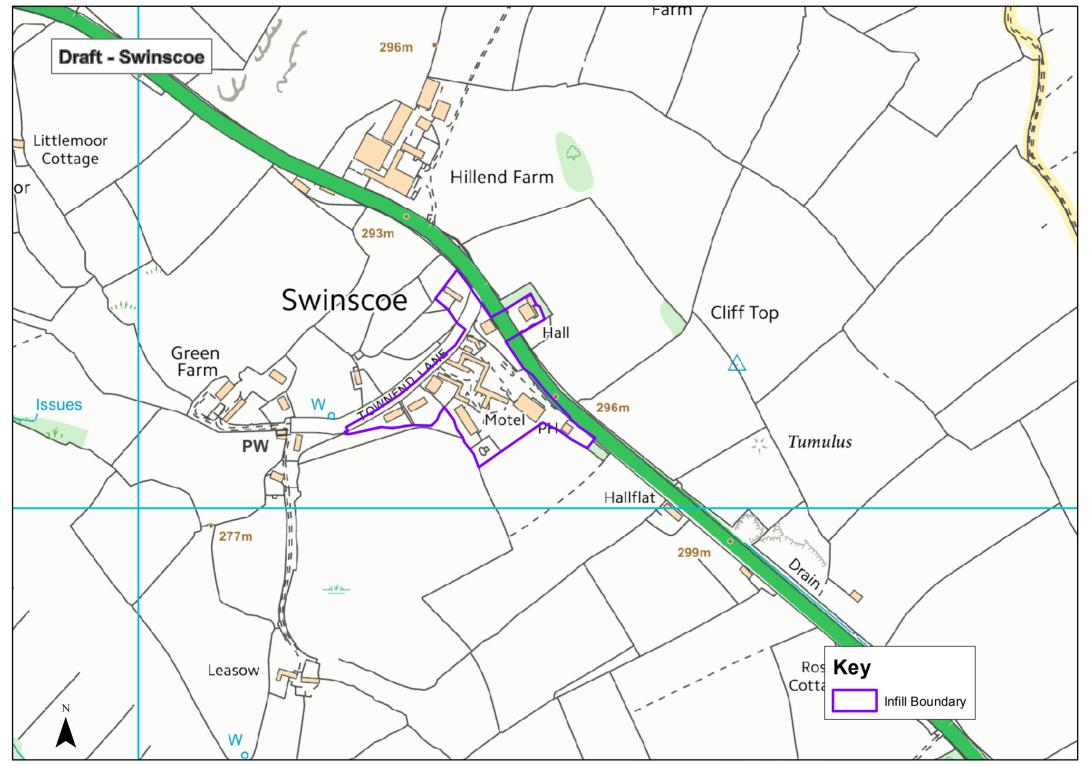


© Crown copyright and database rights 2016 Ordnance Survey 100018384.

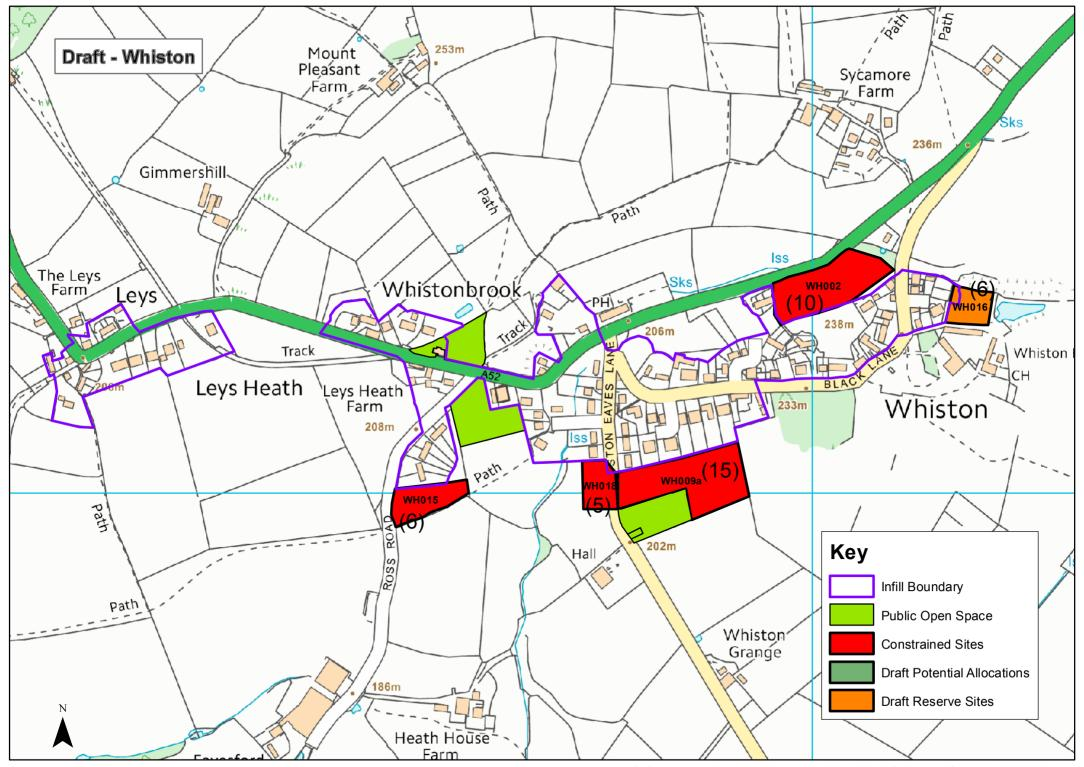




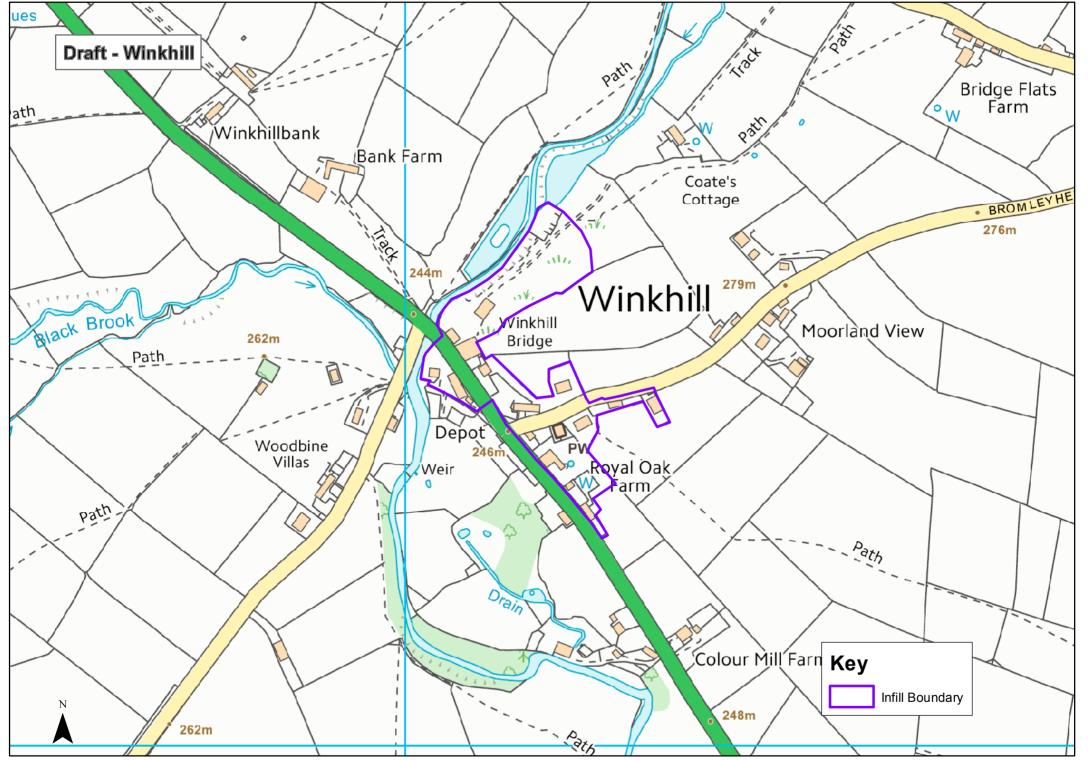




© Crown copyright and database rights 2016 Ordnance Survey 100018384.



© Crown copyright and database rights 2016 Ordnance Survey 100018384.



© Crown copyright and database rights 2016 Ordnance Survey 100018384.